



#### **River Water Quality**

#### Section **2b**: Hydrology & Ecology of Running Waters Prof. Maria Lazaridou School of Biology





#### License

- The educational material subjects to Creative Commons licensing.
- For the educational material, like images, that subjects to other form of licensing, the license is explicitly referred.





University of

River Water Quality School of Biology

# Funding

- This educational material has been developed as part of the educational work of the teacher.
- The project "Open Academic Courses at Aristotle University of Thessaloniki" has only fund the remodeling of educational material.
- The project is implemented under the Operational Program "Education and Lifelong Learning" and cofunded by the European Union (European Social Fund) and national resources.





River Water Quality

School of Biology





# Hydrology & Ecology of Running Waters

River Hydro-morphology

#### **Section Contents**

- 1. Water flow in a stream
- 2. Stream Water Discharge
- 3. Transport of Material
- 4. Stream Profiles
- 5. Sinuosity
- 6. Bars, Riffles & Pools
- 7. Floodplain



Thessalonik

## Water flow in a stream

- Rivers represent the excess of rainfall onto land areas [Precipitation Evaporation (70% Precipitation) – infiltration to groundwater] which flows via channels to the sea.
- 2 types of water flow:
  - ✓ <u>Laminar flow</u> occurs when water is moving very slowly. All water units flow parallel at the same speed
  - ✓ <u>Turbulent flow</u> occurs when the velocity is increased. Most usual pattern of flow, characterized by instability, with neighboring units of water moving in different directions & with different velocities
- Velocity affects the nature of substrate & the biota. The current velocity varies within a stream's cross section due to friction, sinuosity & obstructions. Higher velocity is measured near the surface & the center of a stream, & decreases as a function of depth



#### **Stream Water Discharge**

- Is the volume of water passing a given point during a given period of time (m<sup>3</sup>/sec)
- Depends on channel width, depth & water velocity. Increases when a river receives water from its tributaries
- Discharge controls water chemistry (through dilution) & is related to the transport of suspended sediment
- Long-term monthly discharges characterize the regime of a river. The plot of discharge through time is called "hydrograph"

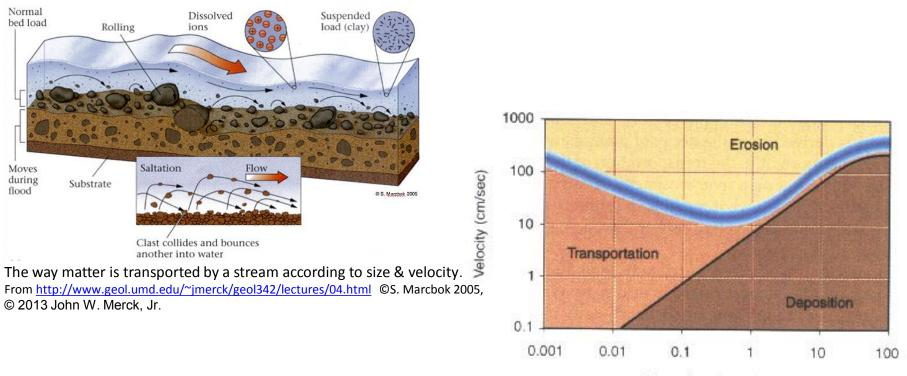


## **Transport of Material**

- Transportation in 3 states:
  - Dissolved Matter amount of material transported in dissolved load (subsurface flow). Solutes derive from chemical weathering of bedrock & soil
  - Suspended Solids particles (<0.06 mm) in suspension depending on stream velocity. Solids derive from erosion of slopes, stream channel & ban</li>
  - ✓ Bed Load coarser sized fragments that cannot be in suspension. Particles moving by traction (rolling, sliding & skipping) along the channel bed
- The amount transported as solid or in suspension depends on basin characteristics, lithology & hydrologic pathways
- Stream competence The size of the particle that can be eroded & transported is a function of current <u>velocity</u>
- Entrainment the incorporation of particles when stream velocity exceeds the entraining <u>velocity</u> for a particular particle size
- Deposition occurs when stream competence falls below a given <u>velocity</u> for a particular particle size



#### **Transport of Material**



Size of particles (mm)

The effect of velocity in the transport of material relatively to their size. From <u>http://www.geol.umd.edu/~piccoli/100/CH12.htm</u>, © 2013 Phil Piccoli



University of

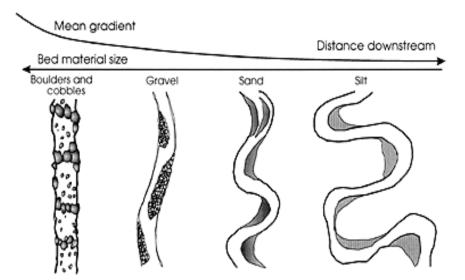
Thessaloniki

River Water Quality School of Biology

#### **Stream Profiles**

- Unlimited variations- Generally a fast-flowing, turbulent mountain stream with the addition of tributaries results in a large & smoothly flowing river that winds through the lowlands to the sea
- Biological variables correlate with stream size & distance downstream
- Substrate also affects the type of fauna:

Group	Preferred Substrate
Lithophilous	Gravel, Cobbles, Boulders
Psammophilous	Sand
Xylophilous	Wood
Phytophilous	Plants



Substrate variability with distance downstream. At the headwaters the gradient is steep resulting downstream in a concave longitudinal

profile. From: http://shorelandmanagement.org/depth/rivers/04.html

Sediment Transport. Adapted from Church, M. 1992. Channel Morphology and Typology. Chapter 6 in The River Handbook, vol. 1, P. Calow and G.E. Petts, eds. pp. 130, 136.



**River Water Quality** 

School of Biology

## Sinuosity

- Is the course a flowing water will follow
- It is measured with the Sinuosity Index – SI:
- ✓ The ratio of channel distance to down valley distance. Values range from 1 (simple, well-defined channels) 4 (highly meandering channels)
- Stream flow creates distinctive landforms composed of straight, meandering & braided channels, channel networks, & flood plains
- **Meandering** is the natural tendency for alluvial channels (SI > 1.5)

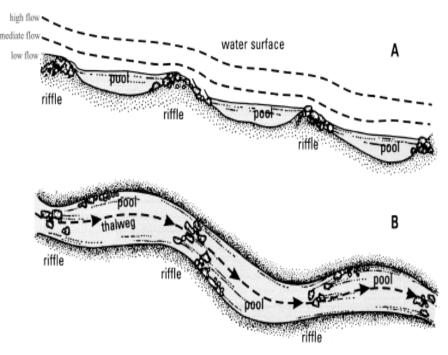


Foto aerial de el Rio Cauto acerca de Guamo Embarcadero, Cuba. From: <u>http://en.wikipedia.org/wiki/File:Rio-cauto-cuba.JPG</u>. By Urdangaray, No rights reserved



## Bars, Riffles & Pools

- Within a stream channel 3 characteristic areas can be found: riffles, pools & runs
  - ✓<u>Riffle</u>: shallow channel, with high velocity & turbulent flow. Turbuler surface & coarse substrate
  - ✓<u>Pool</u>: a deeper channel, with low water velocity &turbulence. Fine substrate & not turbulent surface
  - ✓<u>Run</u>: Deep channel with fast but not turbulent flow. The substrate lacks fine deposits.



Formation of riffles & pools. From: <u>http://www.chesco.org/index.aspx?NID=2118</u> Adapted from North Carolina Cooperative Extension Service, 1999



## Floodplain

- Stream channels through their course influence the shape of the valley
- Floodplain is the self-adjusted flat area near the stream. Is the valley floor prone to periodic inundation during over-bank discharges
- Flooding is a regular & natural behavior of the stream. It is usually accompanied by disasters in urban areas near river shores.

